#ONENYC











EAST SIDE COASTAL RESILIENCY PROJECT

CB3/CB6 Joint Waterfront Task Force Presentation September 20, 2016

CB3/CB6 JOINT TASK FORCE UPDATE September 20, 2016

- 1. Project Overview
- 2. Updated Schedule
- 3. Where We Were Fall 2015 Concept
- 4. New Inputs and Considerations
- 5. Updated Design Concept Preview
- 6. Next Steps

Questions/Discussion

- 1. Project Overview
- 2. Updated Schedule
- 3. Where We Were Fall 2015 Concept
- 4. New Inputs and Considerations
- 5. Updated Design Concept Preview
- 6. Next Steps

EAST SIDE COASTAL RESILIENCYProject Goals

- Provide a reliable, integrated flood protection system;
 minimize use of closure structures and deployables
- Improve waterfront open spaces and access
- Respond quickly to the urgent need for increased flood protection and resiliency
- Achieve implementation milestones and project funding allocations as established by HUD

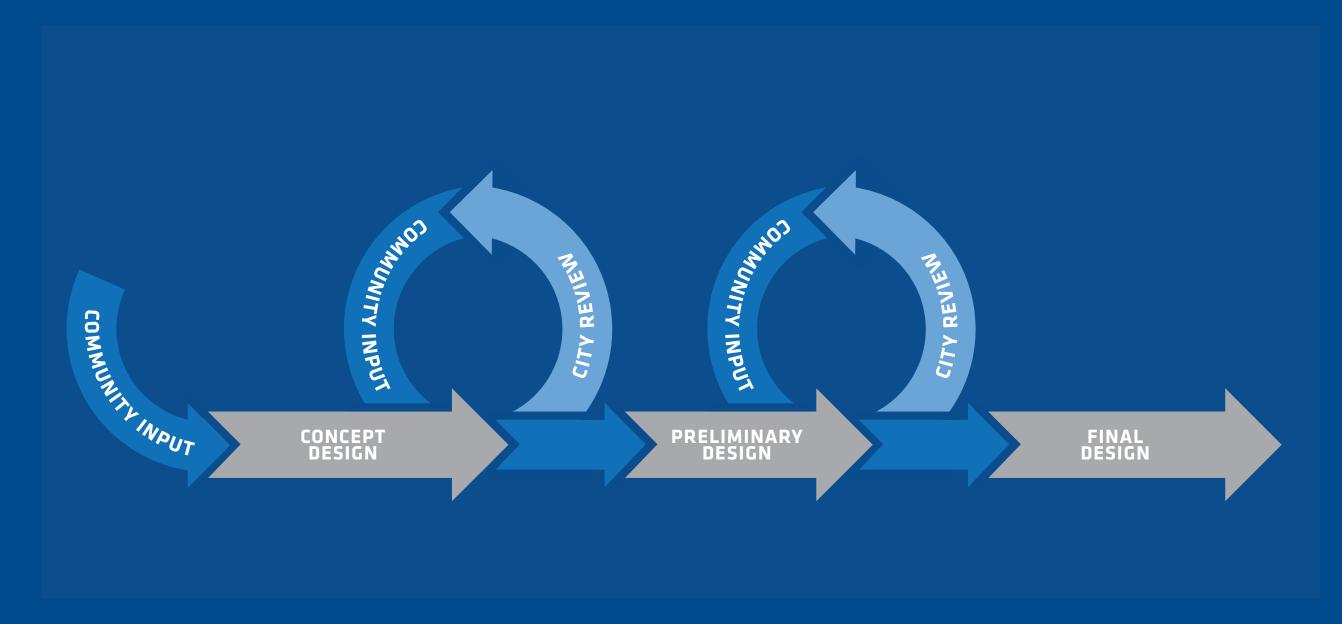


Social Infrastructure





Iterative Design Process



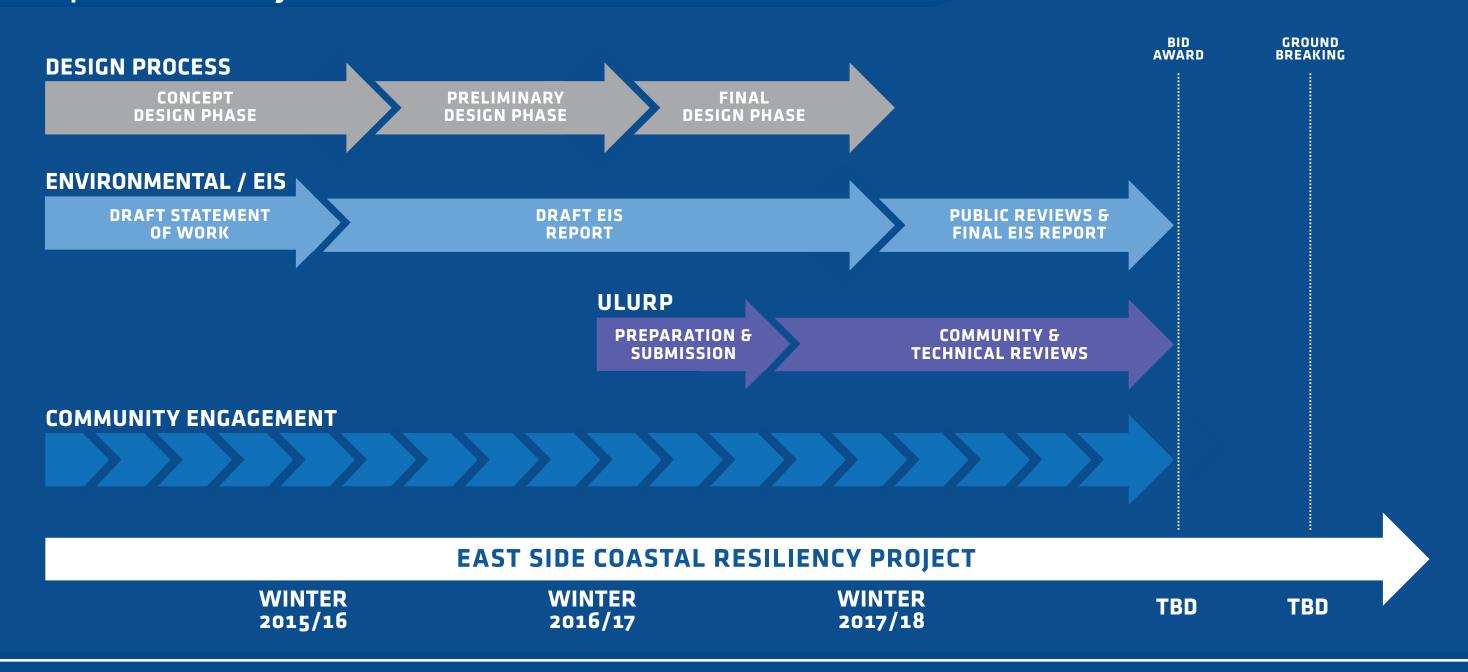
What have we been up to?

Since Fall/Winter 2015:

- Procuring final design team
- Addressing comments on Draft Scope of Work
- Evaluating Alternatives
- Developing draft Environmental Impact Statement (EIS) and permit applications
- Refining concept design based on:
 - -Community input
 - -Agency requirements
 - -Regulatory concerns
 - -Technical constraints
 - -New inputs and considerations

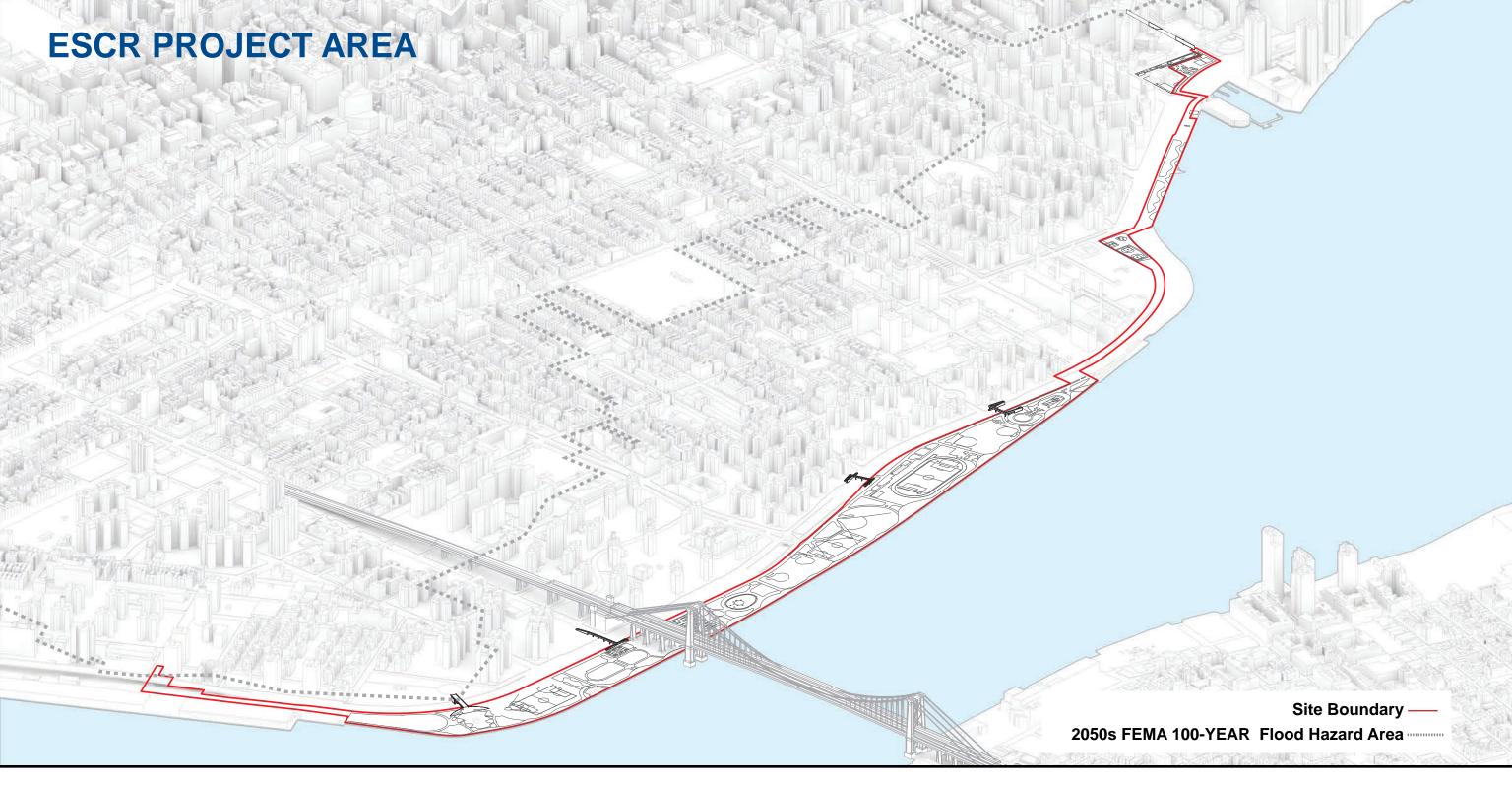
- 1. Project Overview
- 2. Updated Schedule
- 3. Where We Were Fall 2015 Concept
- 4. New Inputs and Considerations
- 5. Updated Design Concept Preview
- 6. Next Steps

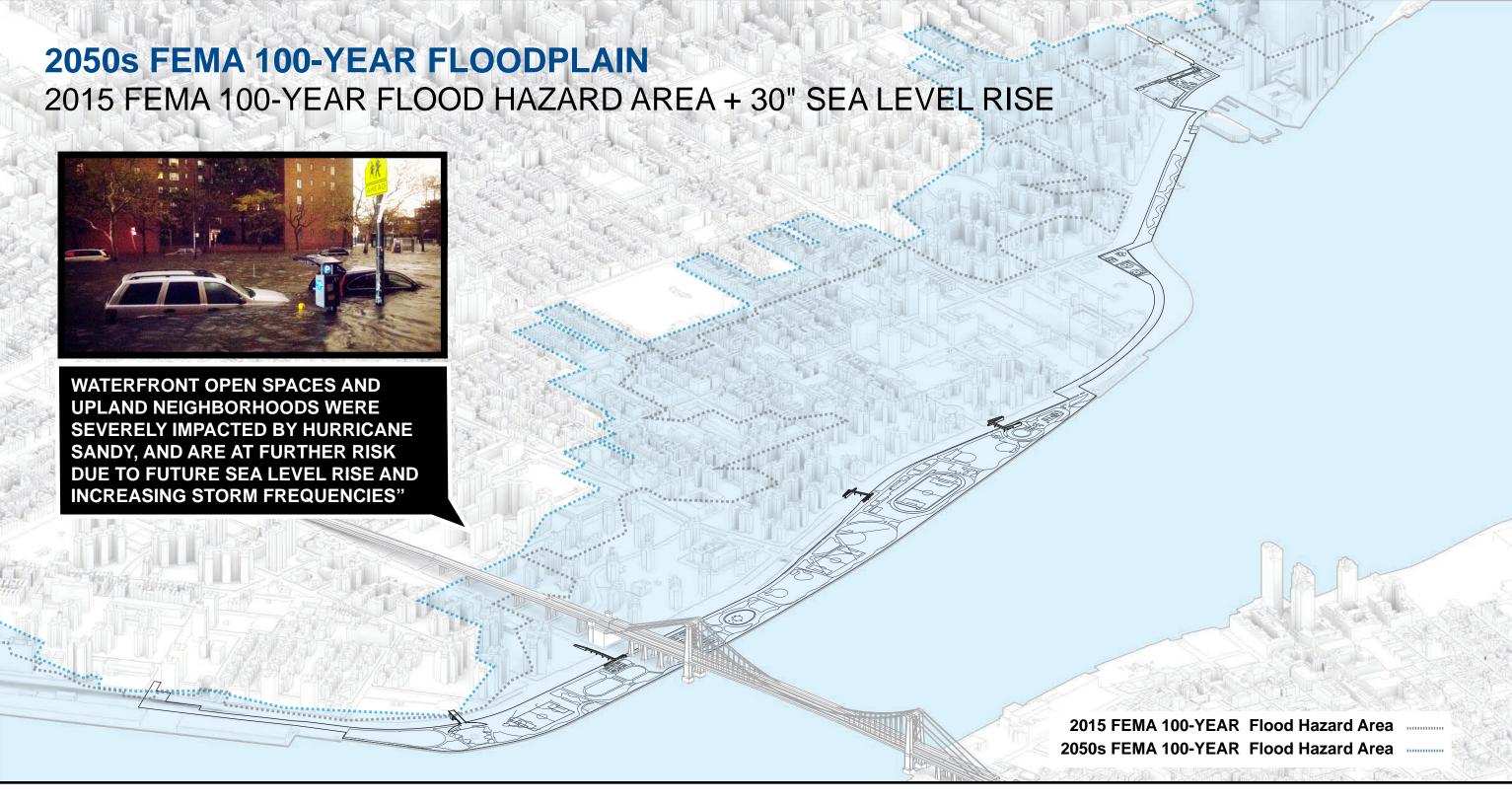
Updated Project Schedule

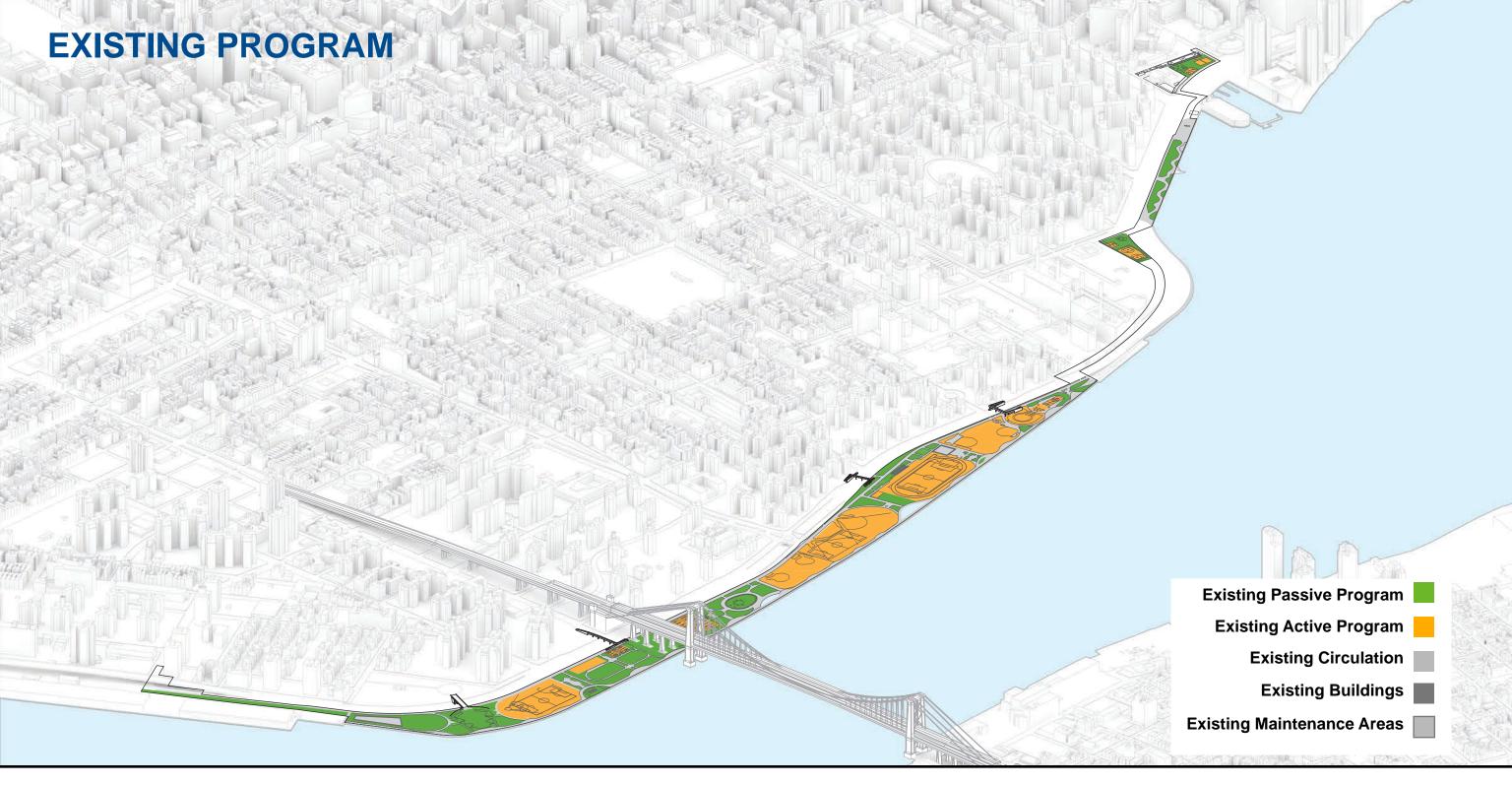


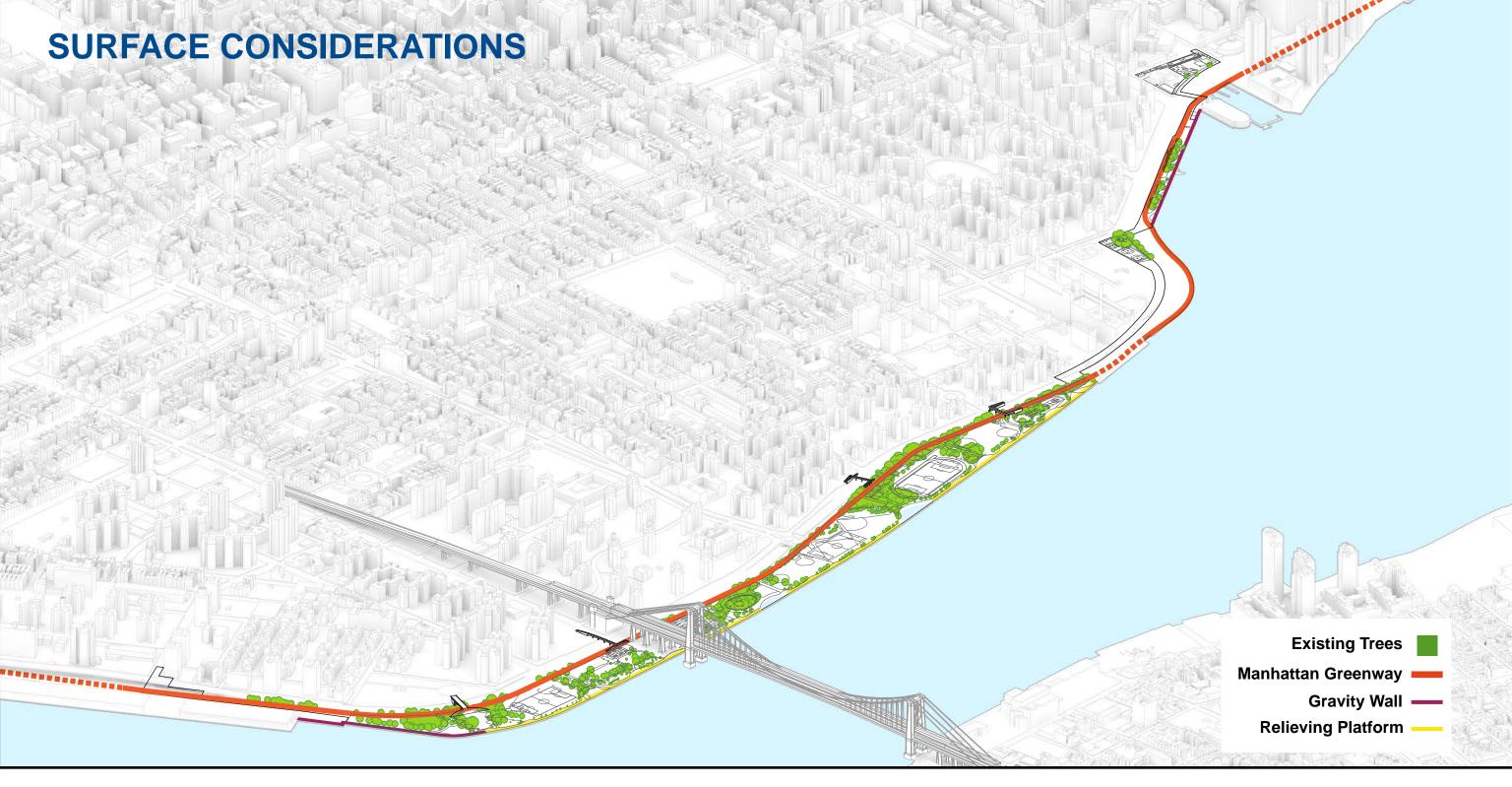
- 1. Project Overview
- 2. Updated Schedule
- 3. Where We Were Fall 2015 Concept
- 4. New Inputs and Considerations
- 5. Updated Design Concept Preview
- 6. Next Steps

PROJECT CONTEXT AND PARAMETERS









2015 Community Engagement Recap

ROUND 1

ROUND 2

ROUND 3

ROUND 4

x2 Meetings

x3 Meetings

x4 Meetings

x2 Meetings



MARCH 19TH + 23RD



MAY 18TH, 28TH, 30TH



JULY 28TH, 29TH, 30TH + SEPT. 10TH



OCTOBER 6TH + 8TH

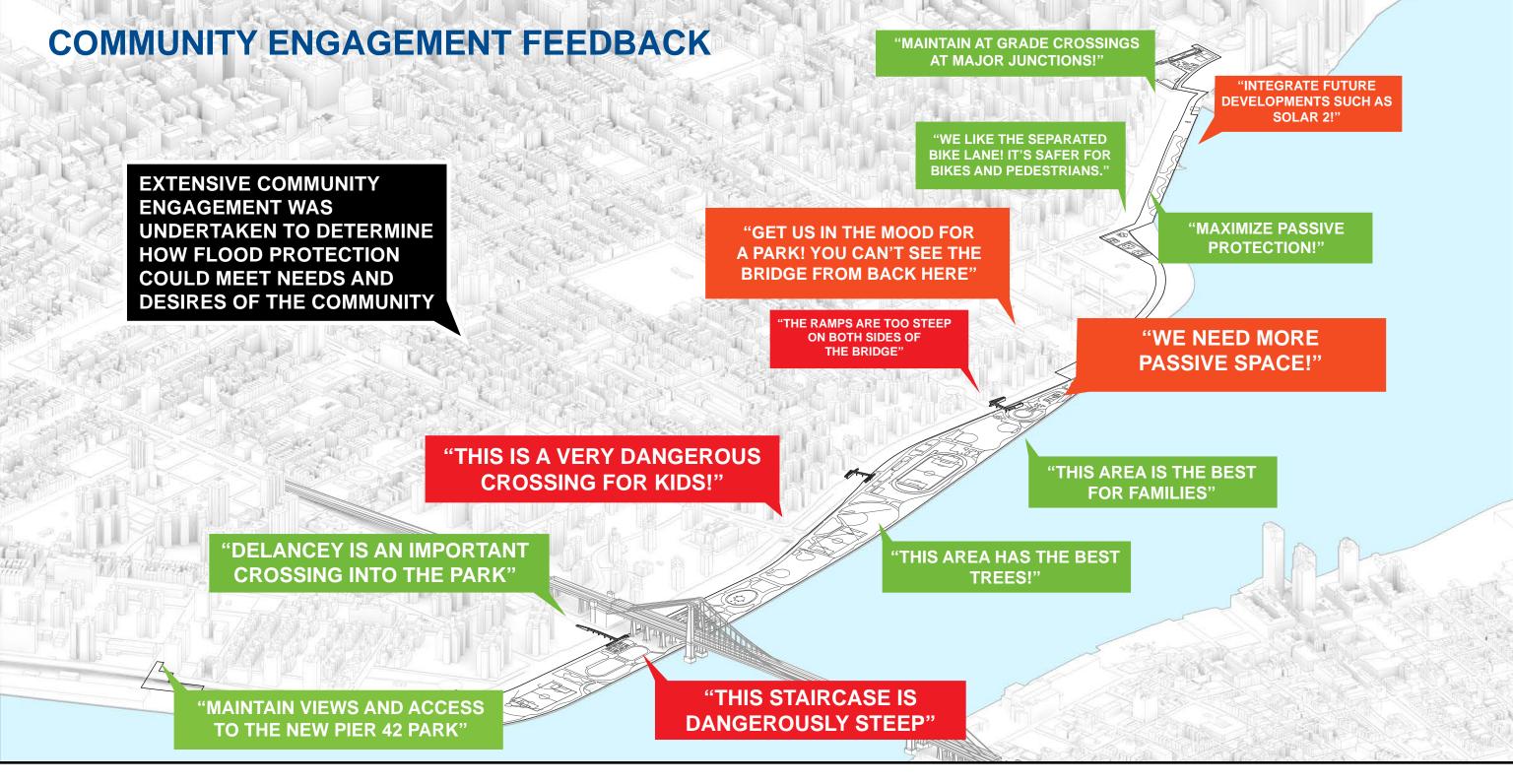
How do you use the waterfront?

Access and Flood Protection: What are the options?

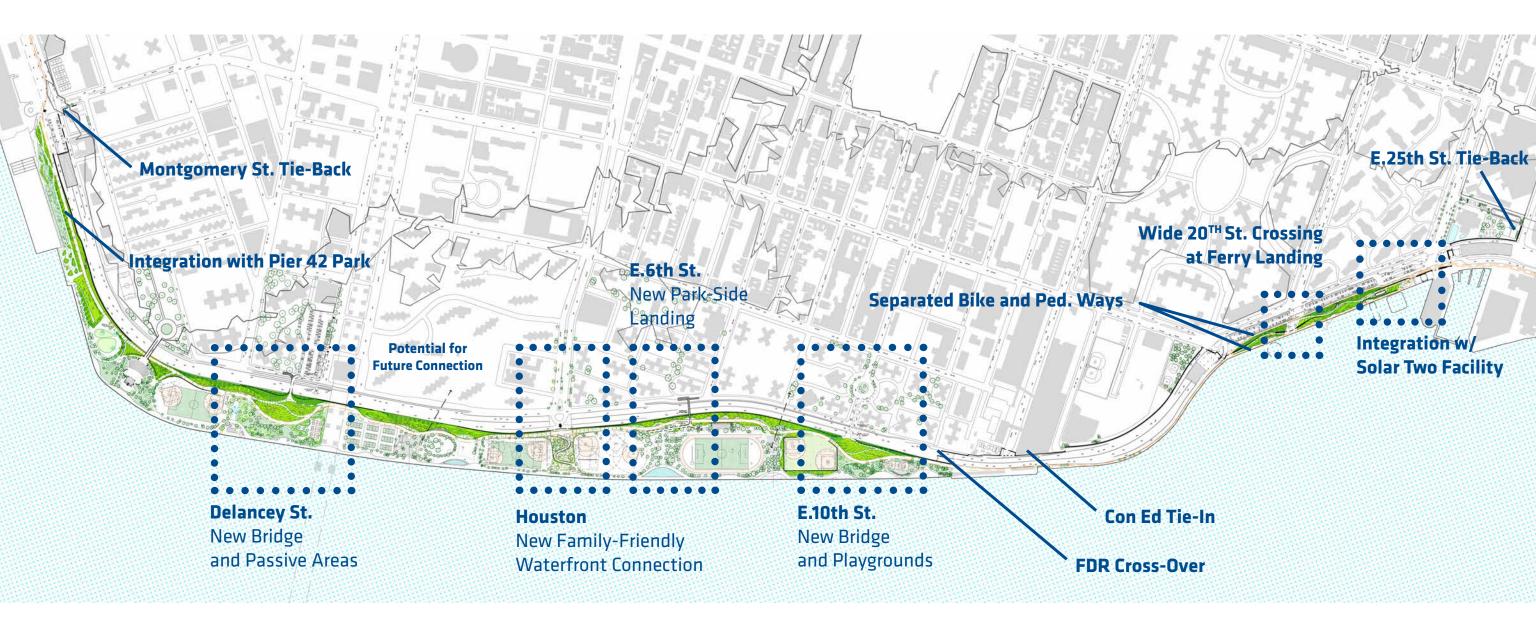
How do we combine options?

Initial Design Direction: Feedback and Discussion

QUARTERLY TASK FORCE MEETINGS



WHERE WE LEFT OFF - FALL 2015 INITIAL DESIGN DIRECTION





- 1. Project Overview
- 2. Updated Schedule
- 3. Where We Were Fall 2015 Concept
- 4. New Inputs and Considerations Preview
- 5. Updated Design Concept
- 6. Next Steps

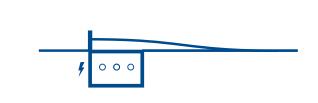
NEW PARAMETERS

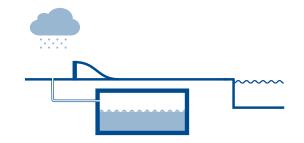
EXPAND AVAILABLE
PROGRAMMING BY CREATING
MORE FLEXIBLE, CASUAL,
MULTI-USE AREAS OF PARK











PARK RESILIENCY DIVERSIFY PROGRAM

M INTEGRATE CON-ED

STORAGE TANK

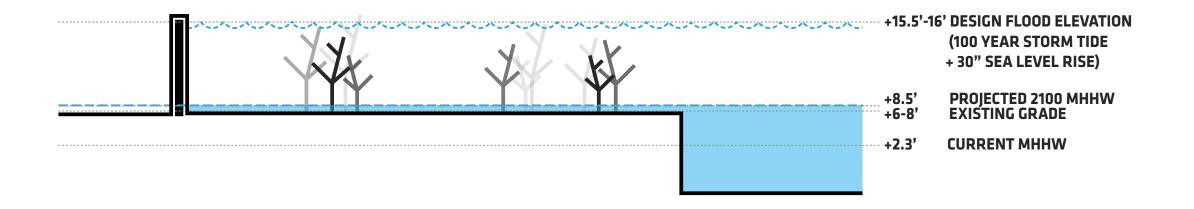
INCORPORATE MORE HOLISTIC RESILIENCE OF WATERFRONT PARKS AND OPEN SPACES

INCORPORATE CRITICAL CON-ED TRANSMISSION LINES, WHICH CARRY 16% OF NYC'S ELECTRICITY



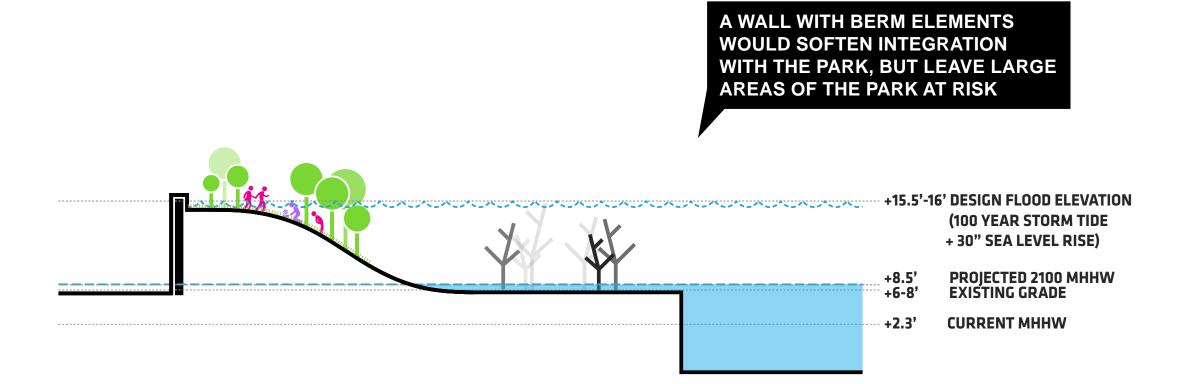
EAST RIVER PARKBASELINE FLOOD PROTECTION

A FLOODWALL ALONG THE BACK EDGE OF THE PARK PROTECTS THE CITY, BUT LEAVES THE PARK OPEN TO DAMAGE FROM FUTURE SEA LEVEL RISE AND HIGHER FREQUENCY STORM EVENTS



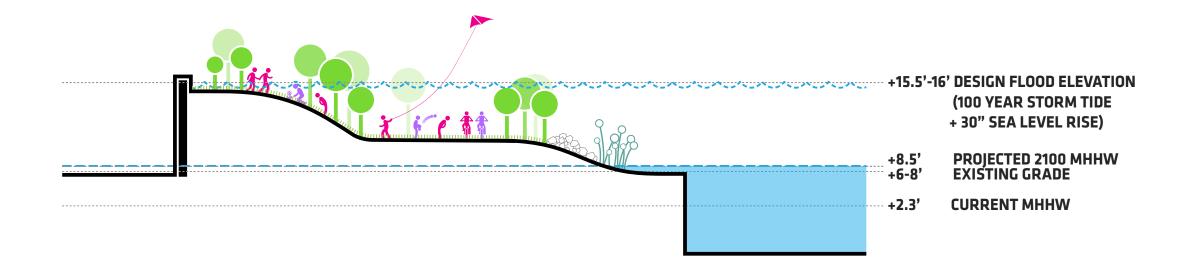
INTEGRATED FLOOD PROTECTION

FALL 2015 CONCEPT



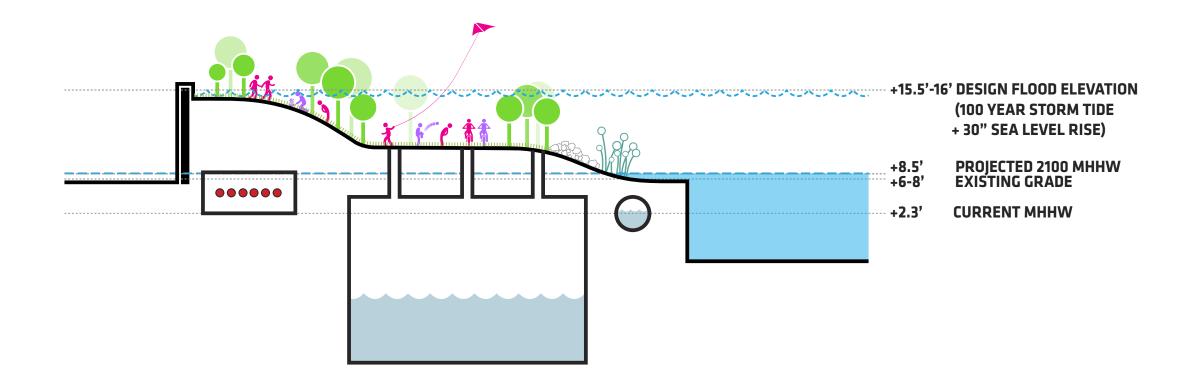
PARK INTEGRATION

INTEGRATING AND RAISING MORE AREAS OF THE PARK BUILDS OPEN SPACE RESILIENCY INTO THE FUTURE

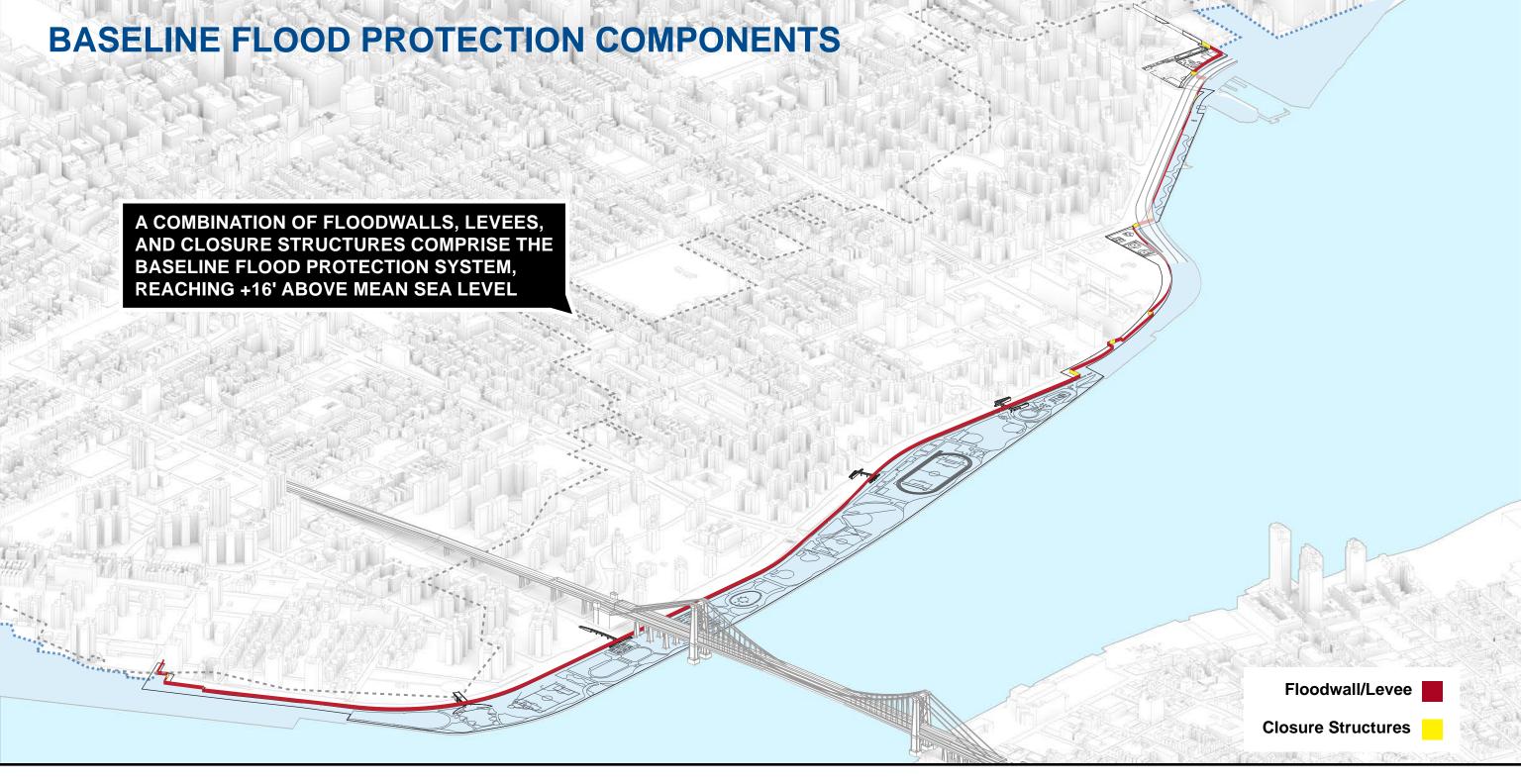


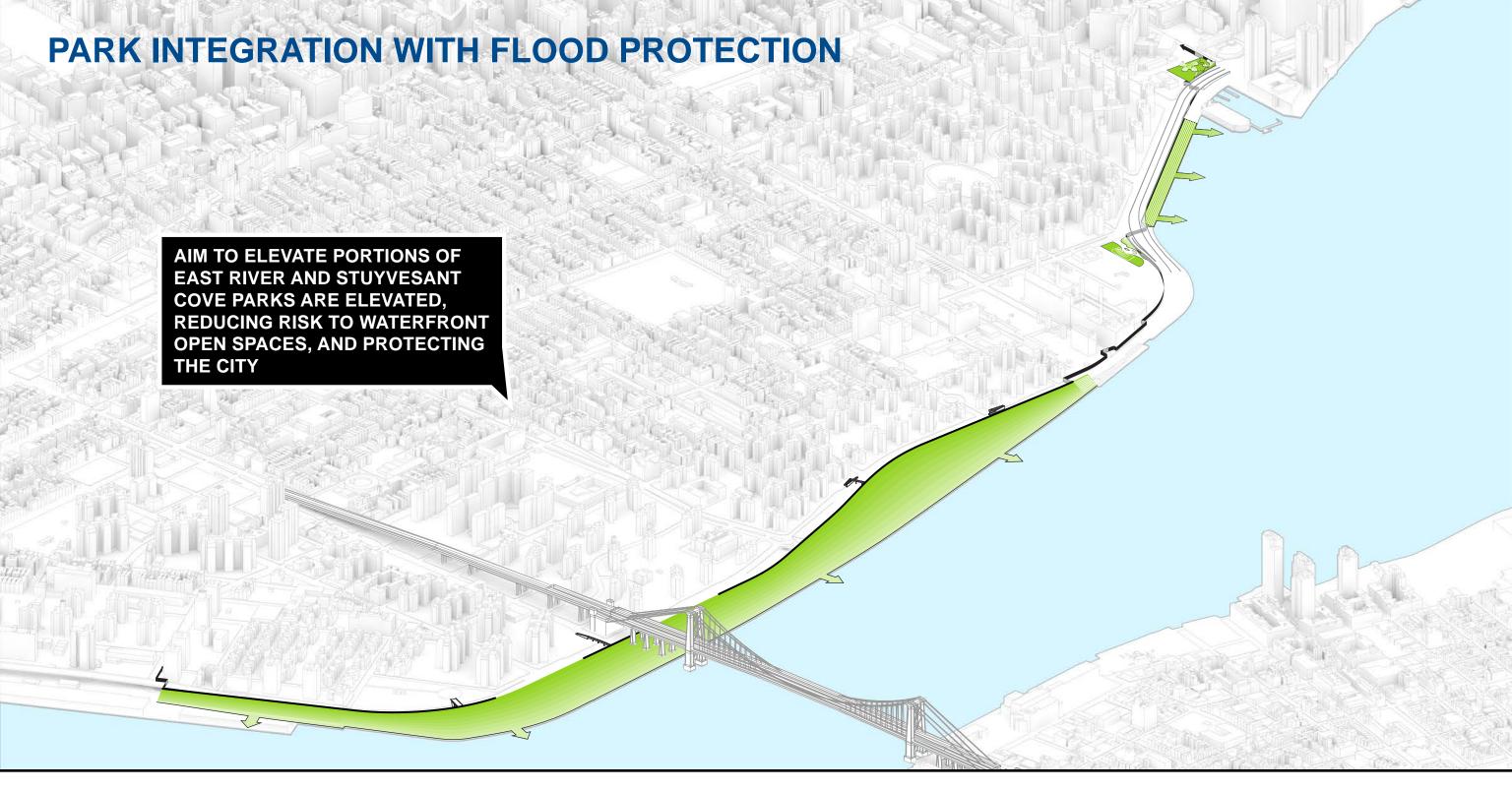
SUB-SURFACE INFRASTRUCTURE

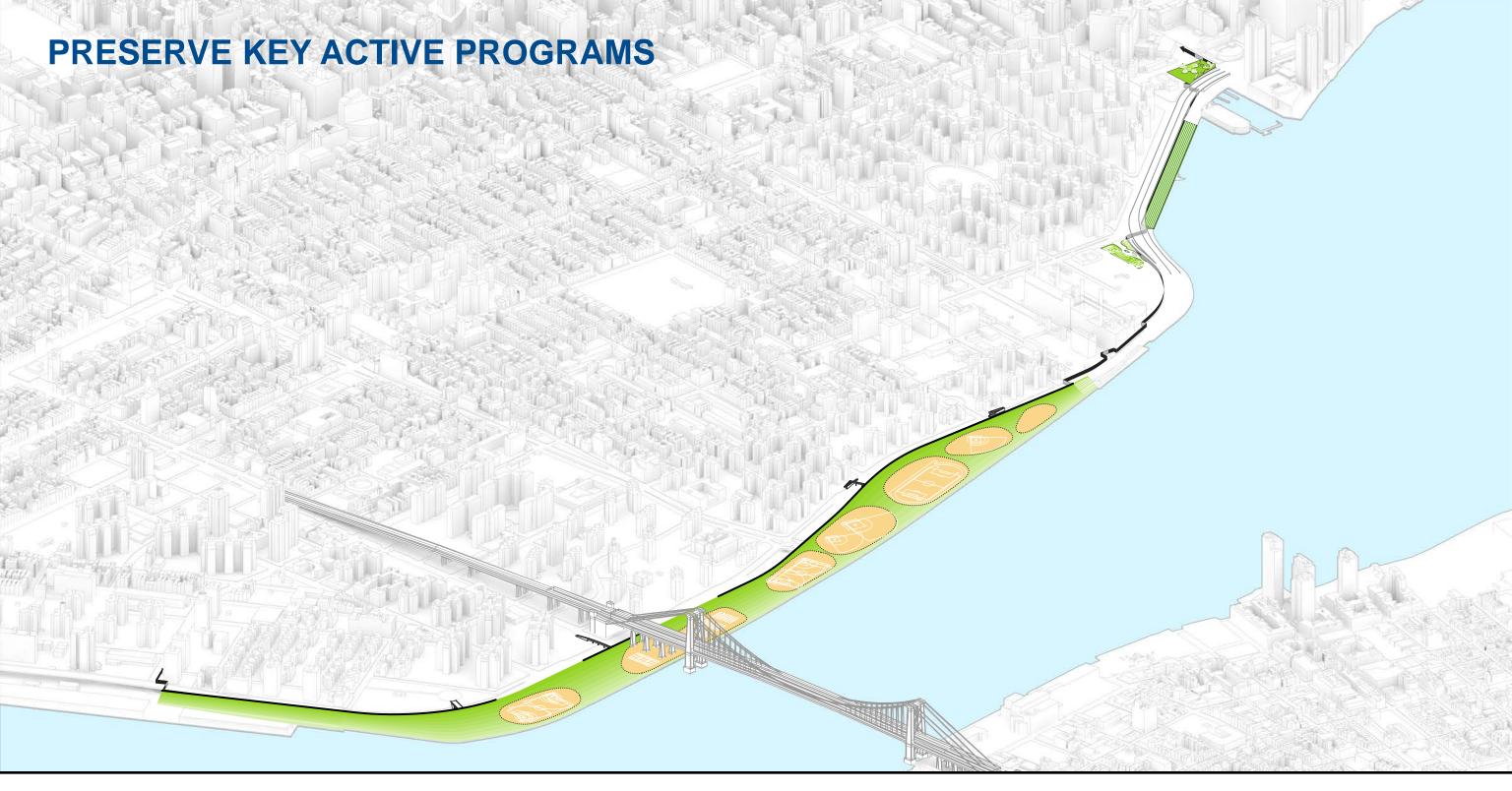
INCREASED LIMIT OF WORK ALSO ALLOWS DESIGN TO ACCOMMODATE NEW RESILIENT SUB-SURFACE INFRASTRUCTURE

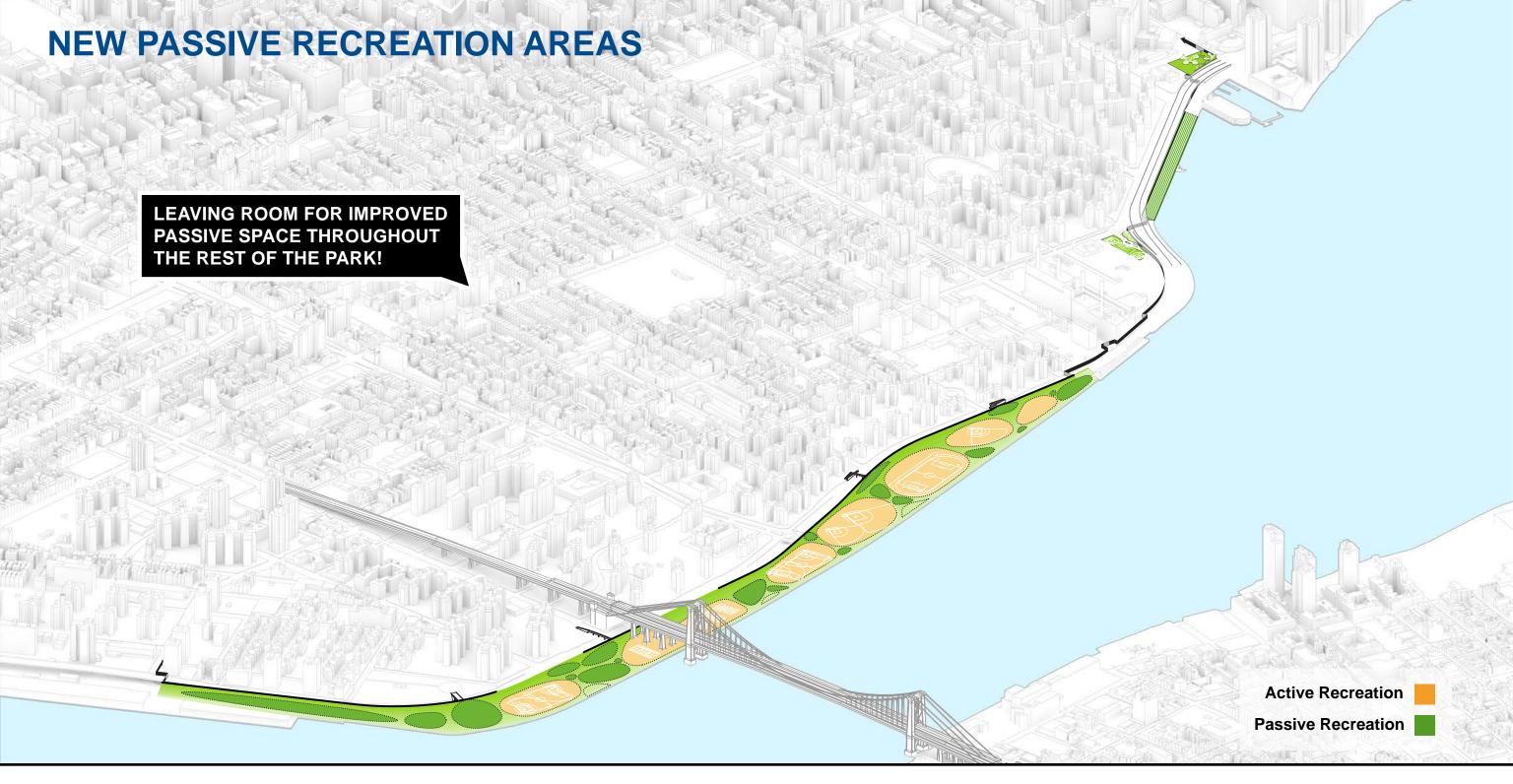


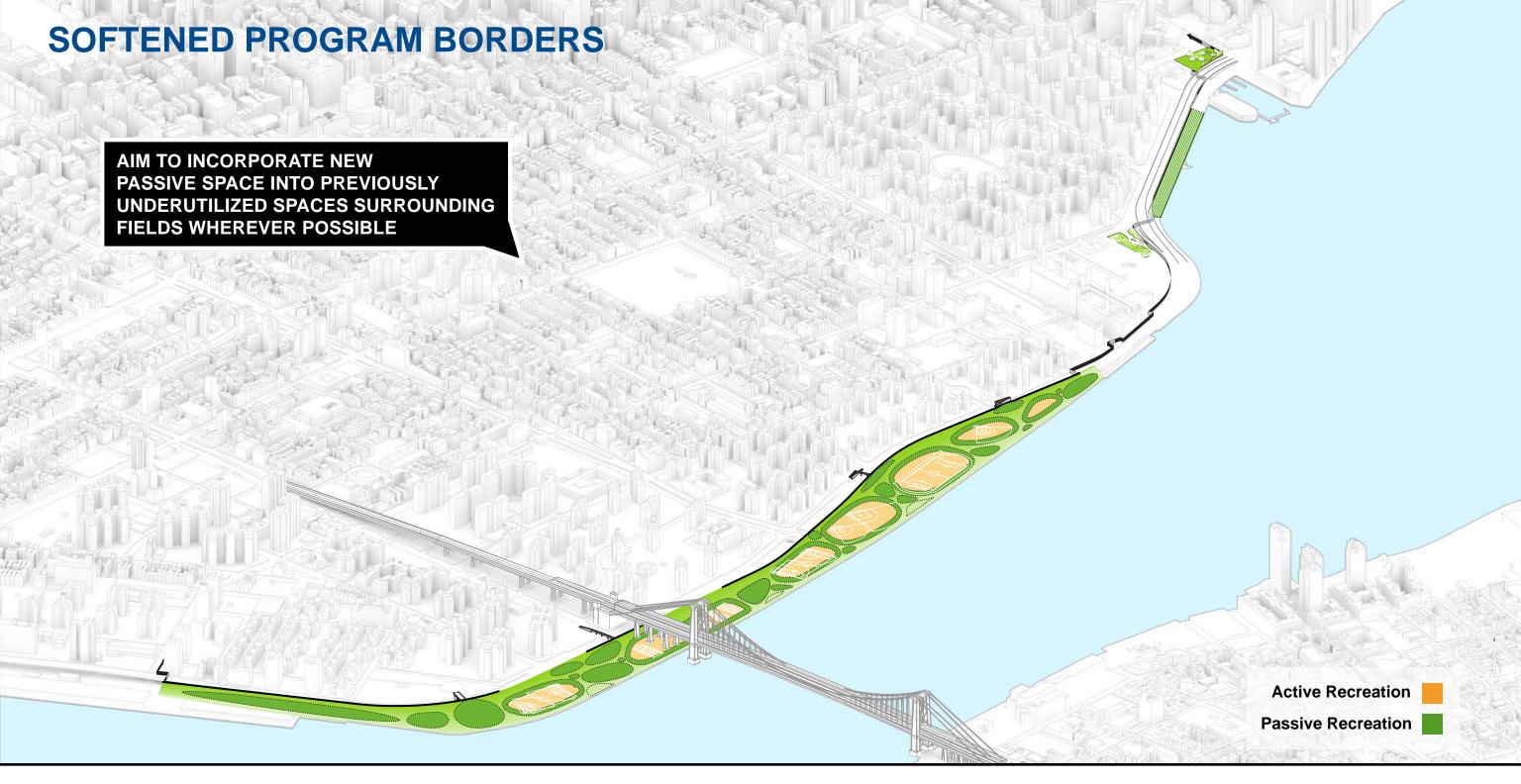
- 1. Project Overview
- 2. Updated Schedule
- 3. Where We Were Fall 2015 Concept
- 4. New Inputs and Considerations
- 5. Updated Design Concept Preview
- 6. Next Steps

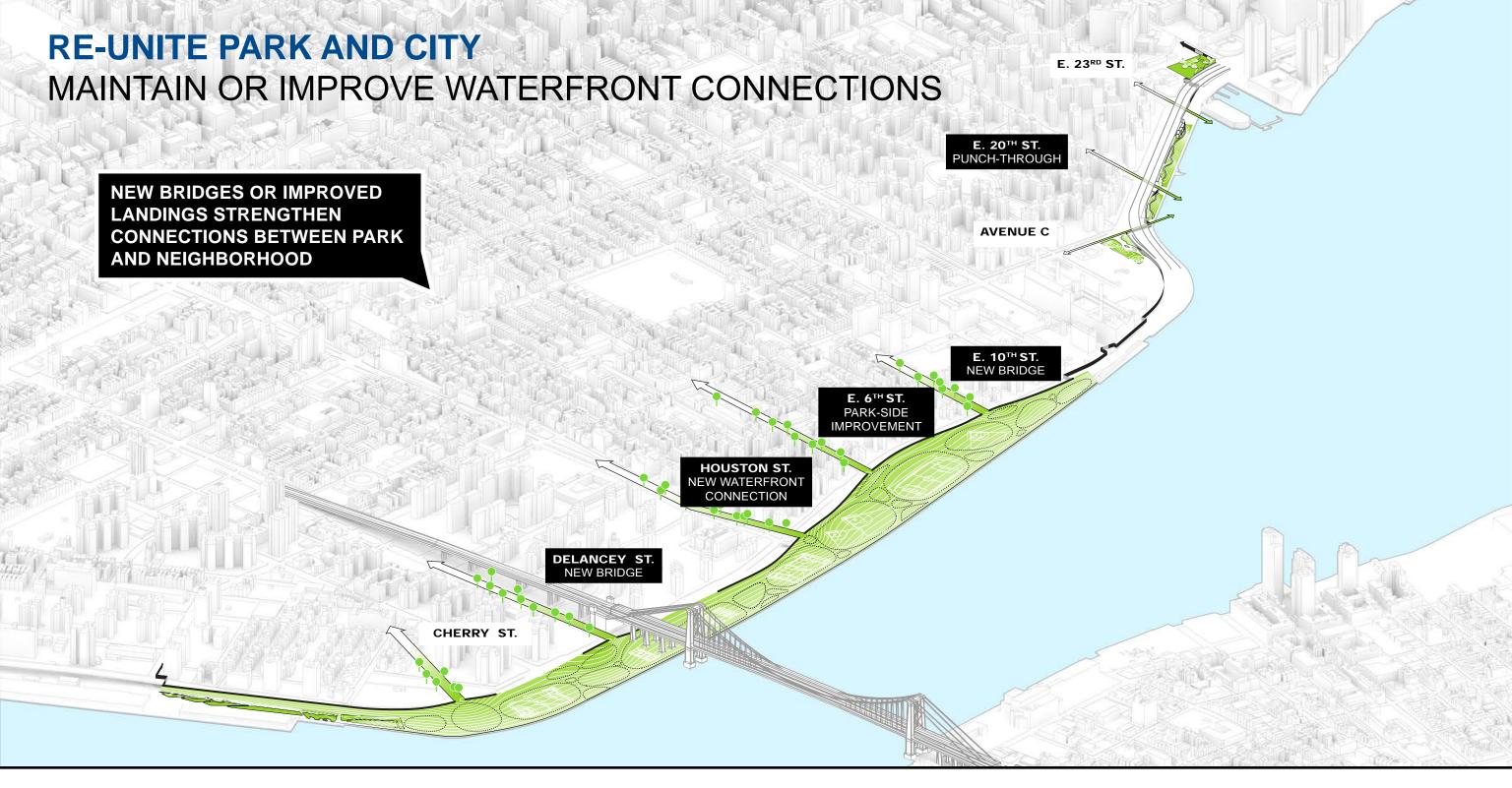


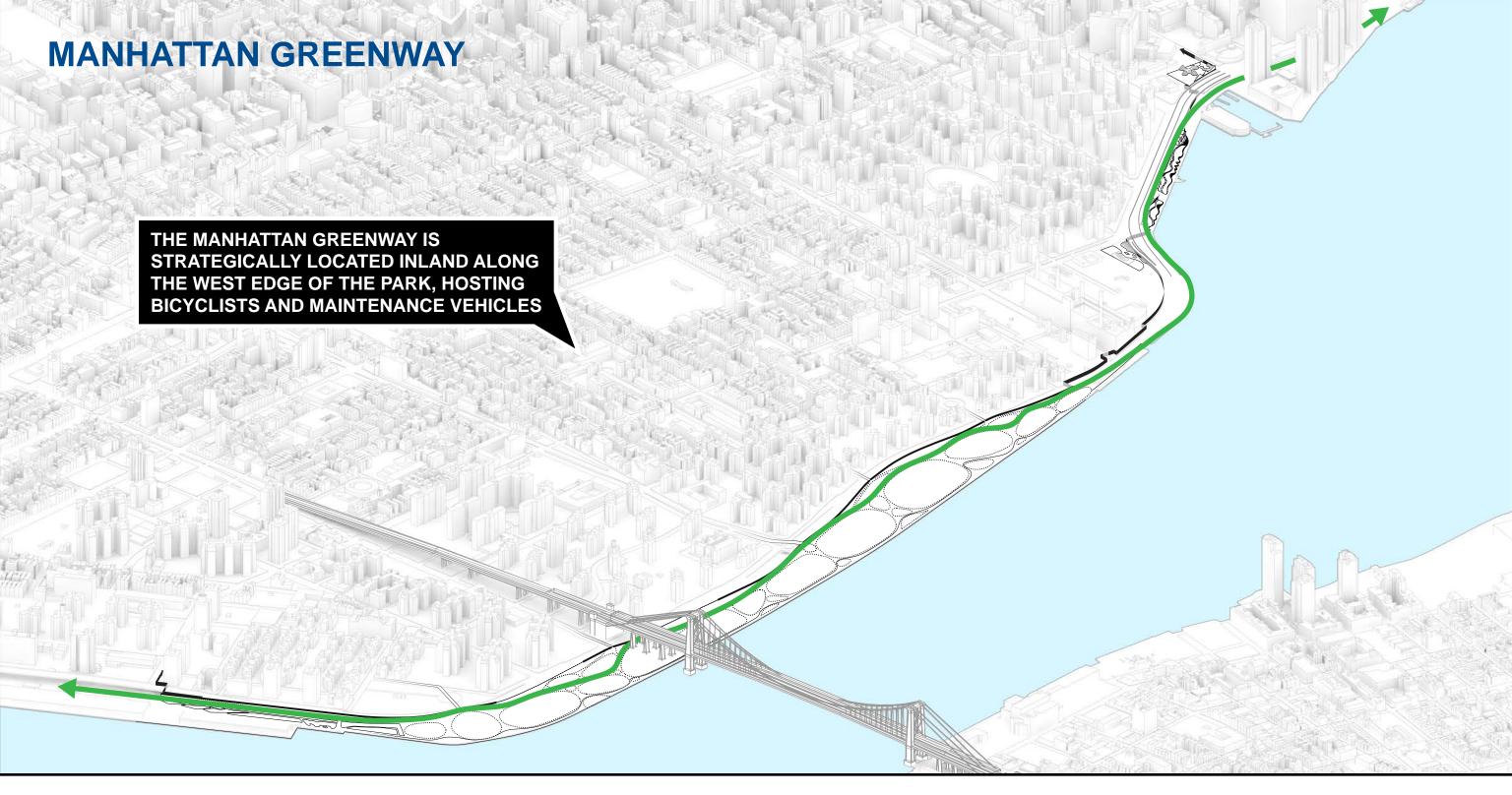


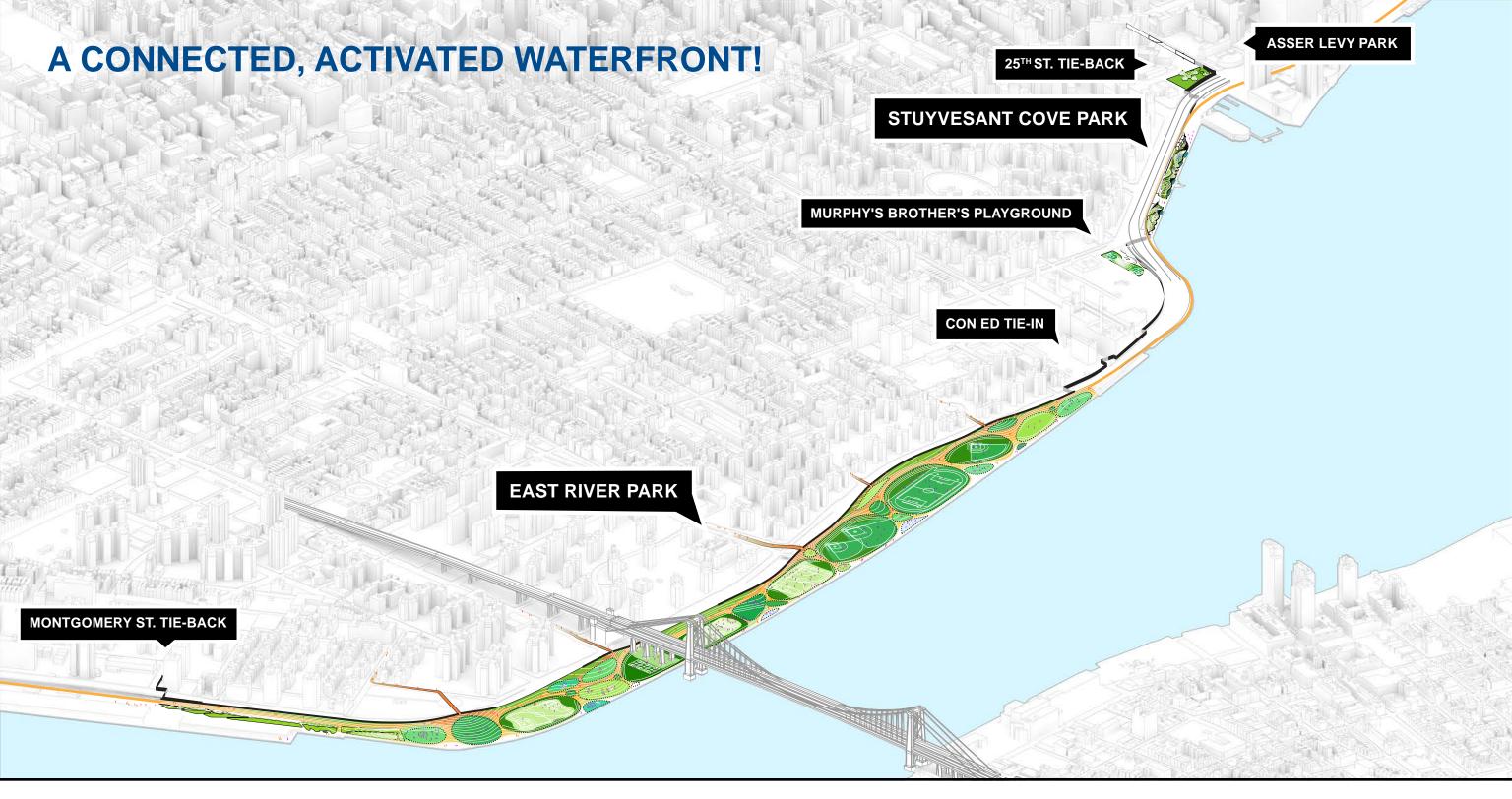


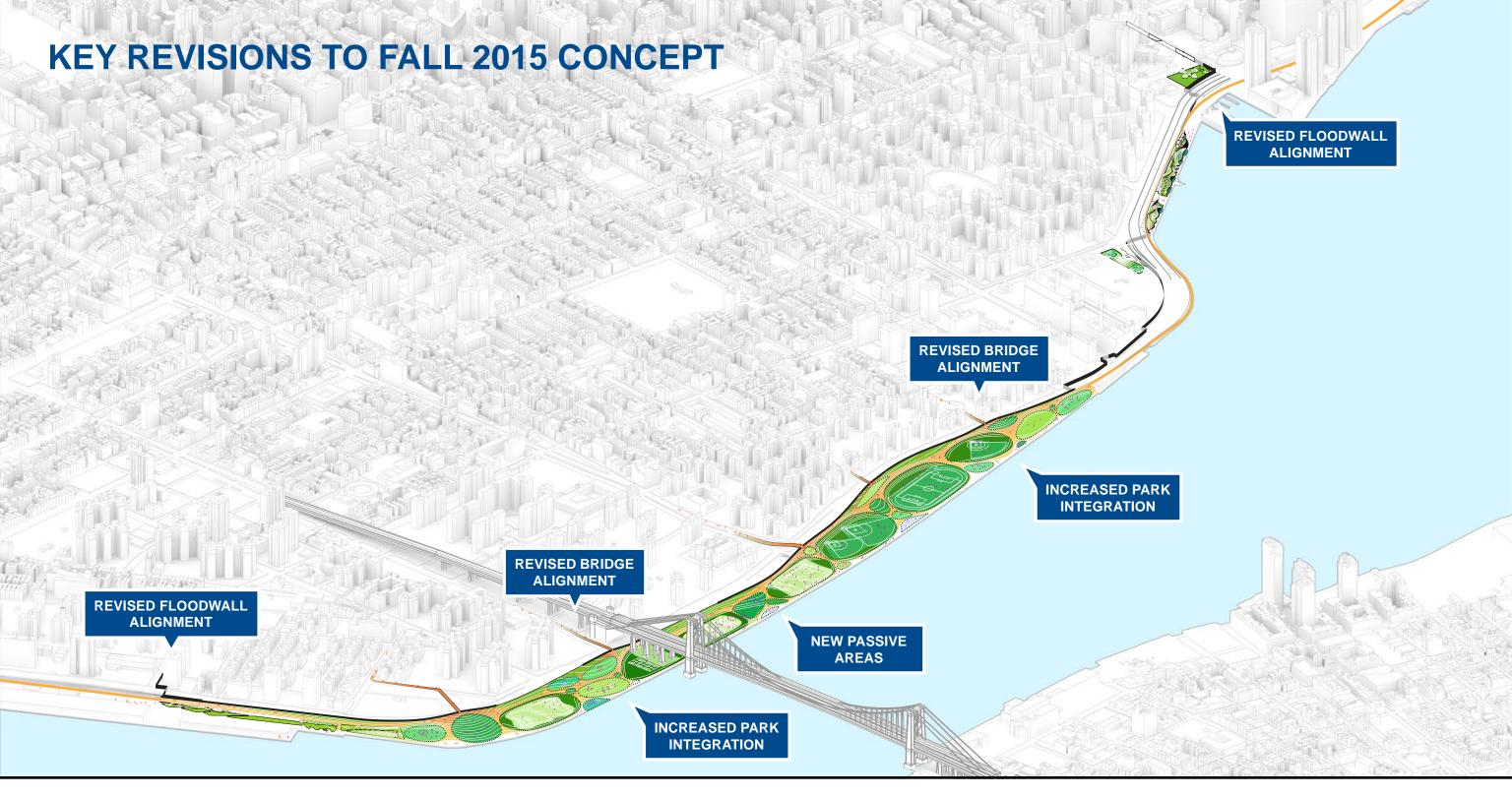


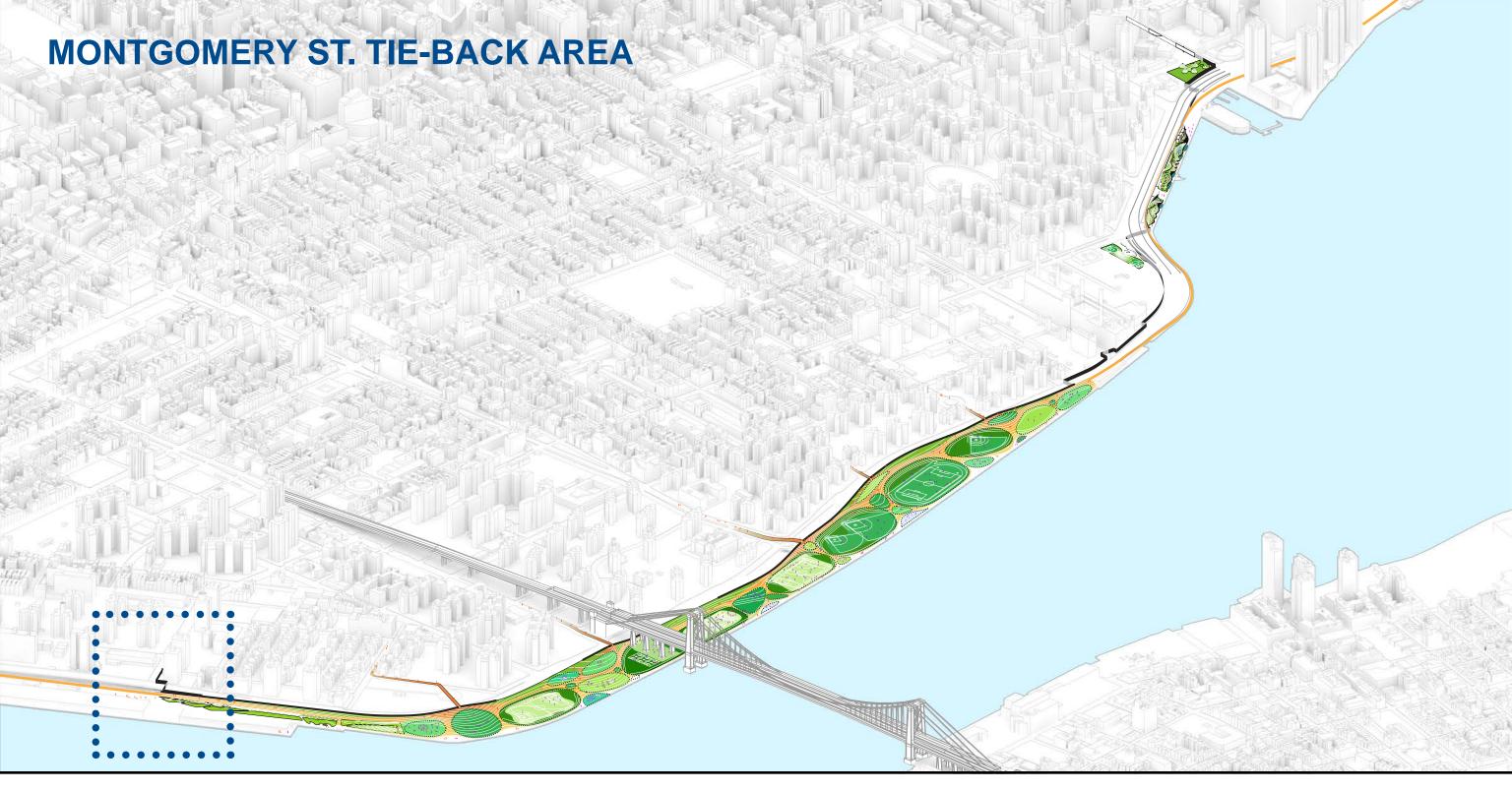








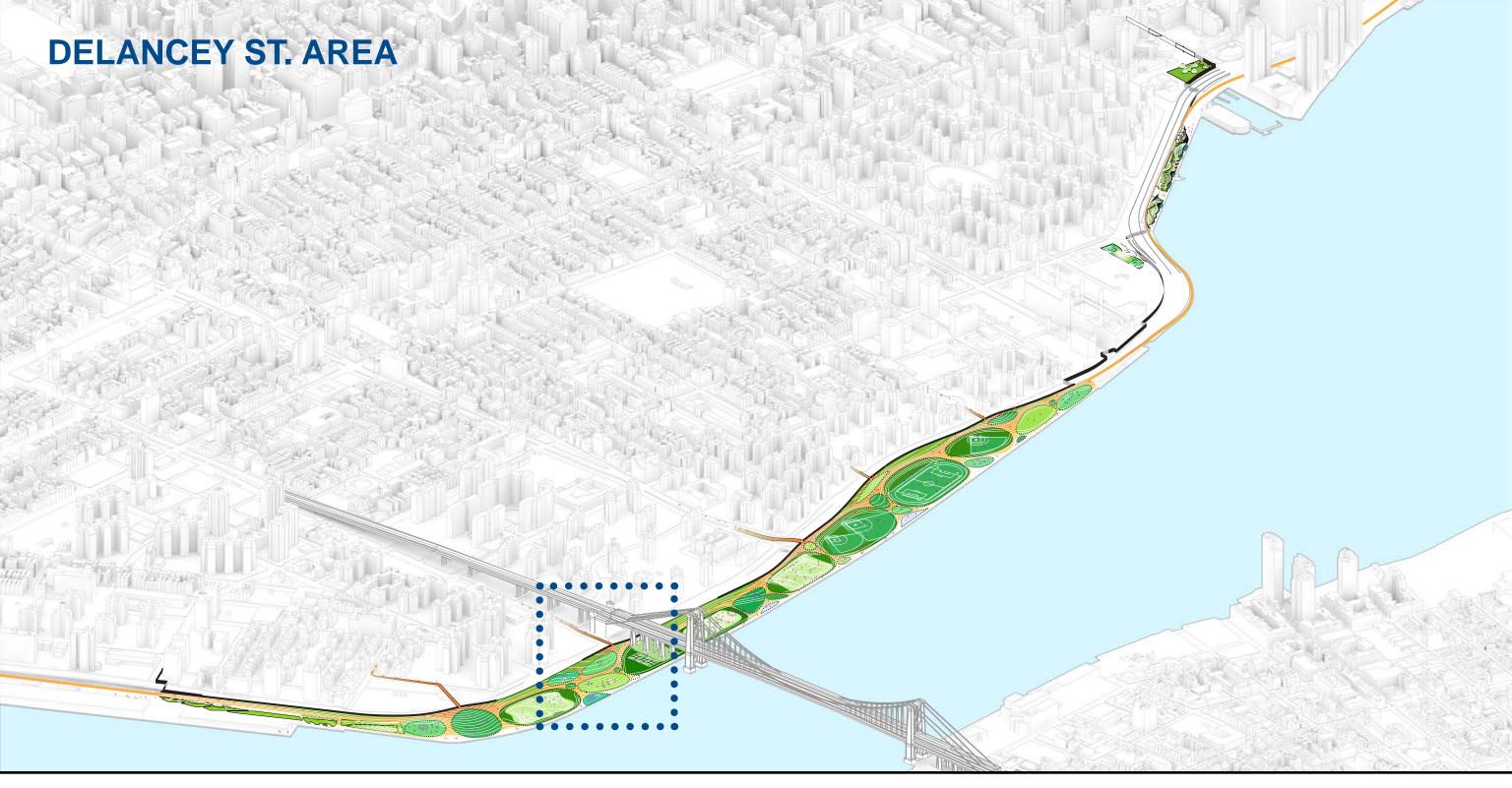






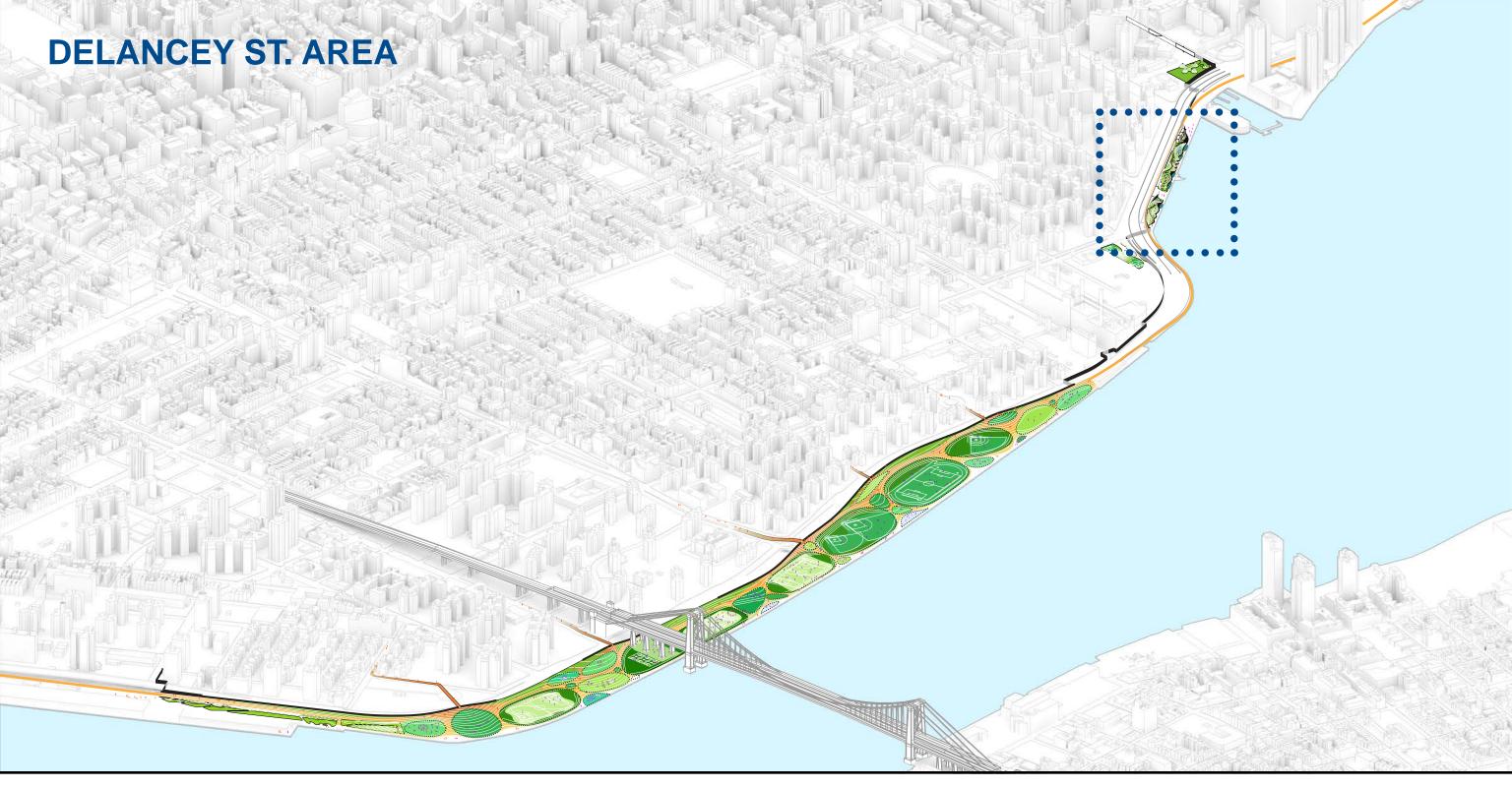
















- 1. Project Overview
- 2. Updated Schedule
- 3. Where We Were Fall 2015 Concept
- 4. New Inputs and Considerations
- 5. Updated Design Concept Preview
- 6. Next Steps

NEXT STEPS

Community Engagement and Revised Concept Roll-Out

TASK FORCE MEETINGS - MAY, SEPT, DEC 2016

PROJECT AREA ONE

MONTGOMERY STREET TIE-BACK - FOCUSED STAKEHOLDER MEETING(S); SEPT, TBD DELANCEY STREET BRIDGE LANDING - FOCUSED STAKEHOLDER MEETING(S); AUG, TBD 10TH STREET BRIDGE LANDING - FOCUSED STAKEHOLDER MEETING(S); TBD PDC CONCEPTUAL SUBMISSION OVERVIEW - CB3 PARKS COMMITTEE; OCT PROJECT AREA ONE NORTH - COMMUNITY UPDATE SESSION; TBD PROJECT AREA ONE SOUTH - COMMUNITY UPDATE SESSION; TBD

PROJECT AREA TWO

EAST 25TH STREET TIE-BACK - FOCUSED STAKEHOLDER MEETING(S); TBD PDC CONCEPTUAL SUBMISSION OVERVIEW - CB6 PARKS, LANDMARKS, AND CULTURAL AFFAIRS COMMITTEE; OCT MURPHY'S BROTHER'S AND ASSER LEVY PARKS - COMMUNITY INPUT SESSION; TBD PROJECT AREA TWO - COMMUNITY UPDATE SESSION - TBD

NEXT STEPS

Preliminary Design



WE ARE HERE

Concept Design

Concept Revision

Preliminary Design

Final Design

Dec. 2014 - Dec. 2015

May 2016 - August 2016

September 2016 - February 2017

March 2017 - October 2017

- -Plan Refinement
- -Detailed Planting Strategy
- -Materiality, Paving, and Furnishing
- **-Design of Park Amenities**
- -Detailed Park Design
- -Detailed Wall and Tie-Back Design
- -Detailed Bridge Design
- -Detailed M+O Strategy
- -Construction Sequencing

Questions/Discussion